

For Creek Boundary Report See Sheet 8.

Area of New Road

				9658	² m ²	Scale 1:5000 - Lengths are in Metres Immund I	3. <u> </u> 550 600 650 700
	No.	by	Checked By	Date	Comments		
	Α	ΤG	MK	21.06.21	Initial calc check for DP		I 150 mm State copyright reserved.
	В	ΤG	CU			Plan of Lots 550-587, 5007 & 8004	Scale: 1:5000
RS HAVILL GROUP	С	TG	TG	15.12.21	Emt G for UU water added Sequenced to follow 9B.	and Easements F & G in Lot 5007 Cancelling Lot 5007 on SP330389	Format: STANDARD
SAUNDERS HAVI						LOCAL GOVERNMENT: <i>IPSWICH CITY</i> LOCALITY: <i>COLLINGWOOD PARK</i> Meridian: <i>MGA (Zone 56)</i> Survey Records: No	SP327889

Land Title Act 1994 ; Land Form 21B Version 2	d Act 1994	WARNING : Folded or Mutilated Plans will not be accepted.SheetofPlans may be rolled.Information may not be placed in the outer margins.				
	(Dealing No.)	4. Lodged by (Include address, phone number, email, reference, and Lodger Code)				
l.	Existing	Created				
Title Reference	Description	New Lots	Road	Secondary Interests		
_	Lot 5007 on SP330389	550-587, 5007 & 8004	New Rd	Emts F & G		

MORTGAGE ALLOCATIONS

Mortgage	Lots Fully Encumbered	Lots Partially Encumbered				
715752561	550-587, 5007 & 8004					

ENCUMBRANCE EASEMENT ALLOCATIONS

Easement	Lots to be Encumbered
602259878 (Emt A on RP116226)	5007
720018953 (Emt B on SP312157)	5007
720393037 (Emt D on SP317659)	5007
720393038 (Emt E on SP317659)	5007
(Emt C on SP323153)	5007

EXISTING ADMINISTRATIVE ADVICE ALLOCATIONS

Administrative Advice	Lots to be Encumbered
714705299 (Veg Notice)	550-587, 5007 & 8004

PRELIMINARY

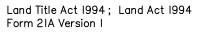
6.	Building	Format	Plans onl	y.
----	----------	--------	-----------	----

I certify that :

* As far as it is practical to determine, no part of the building shown on this plan encroaches

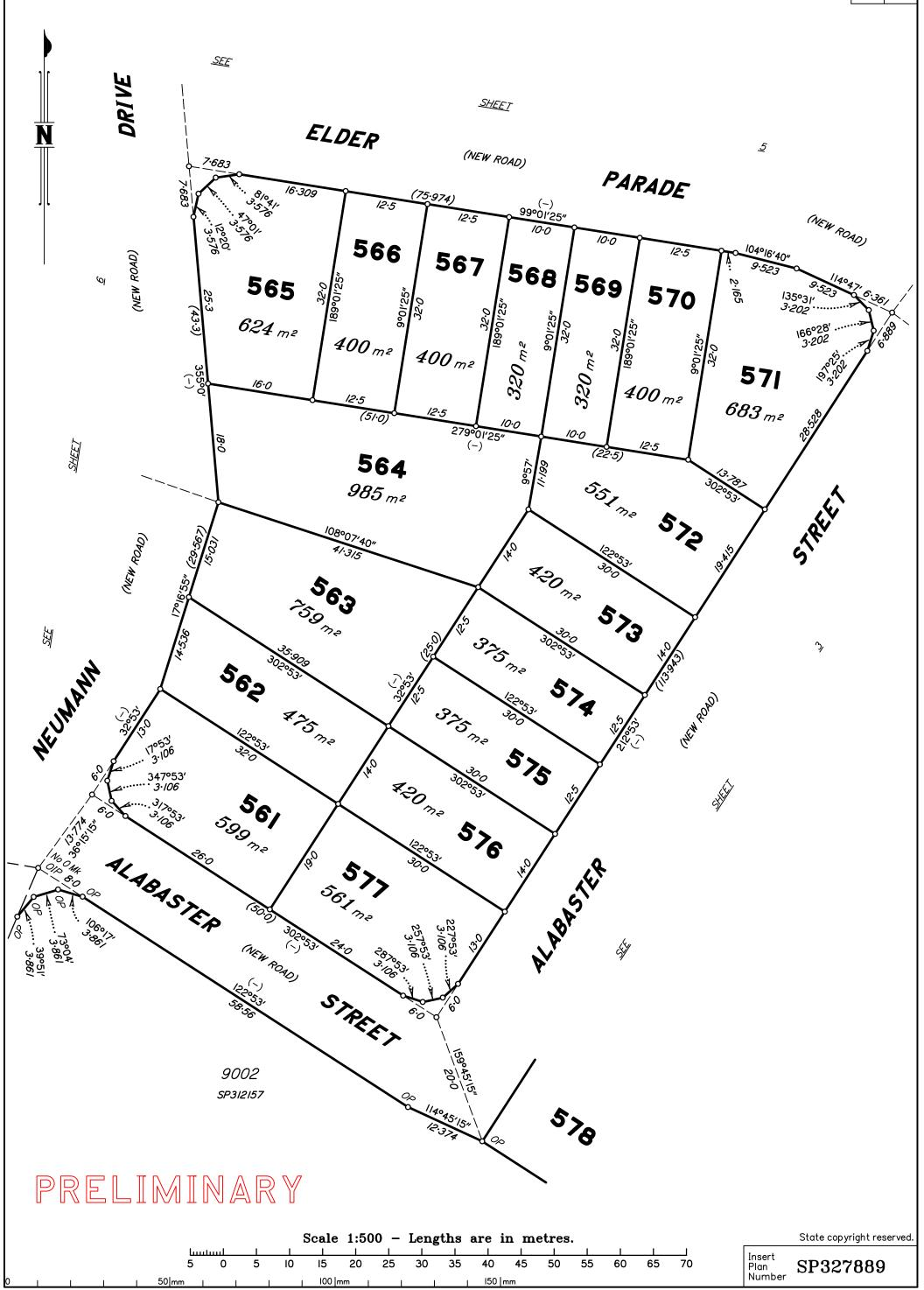
		1	onto adjoining lots or road; * Part of the building show encroaches onto adjoining	n on this plan
550-560 & 8004	Por 62			
561–564 & 572–587	Por 63		Cadastral Surveyor/Directo #delete words not required	pr* Date
565-571	Pors 62 & 63		7. Lodgement Fees :	
5007	Pors 62, 63, 66 & 67		Survey Deposit Lodgement	\$ \$
Lots	Orig		New Titles	\$
2. Orig Grant Allocation :		5. Passed & Endorsed :	- Photocopy	\$
			Postage	\$
з. References : Dept File :		By : SAUNDERS HAVILL GROUP PTY LTD Date :	TOTAL	\$
Local Govt : Surveyor : 6777—Stg 19		Signed : Designation : Endorsing Officer	8. Insert Plan SP32 Number	7889

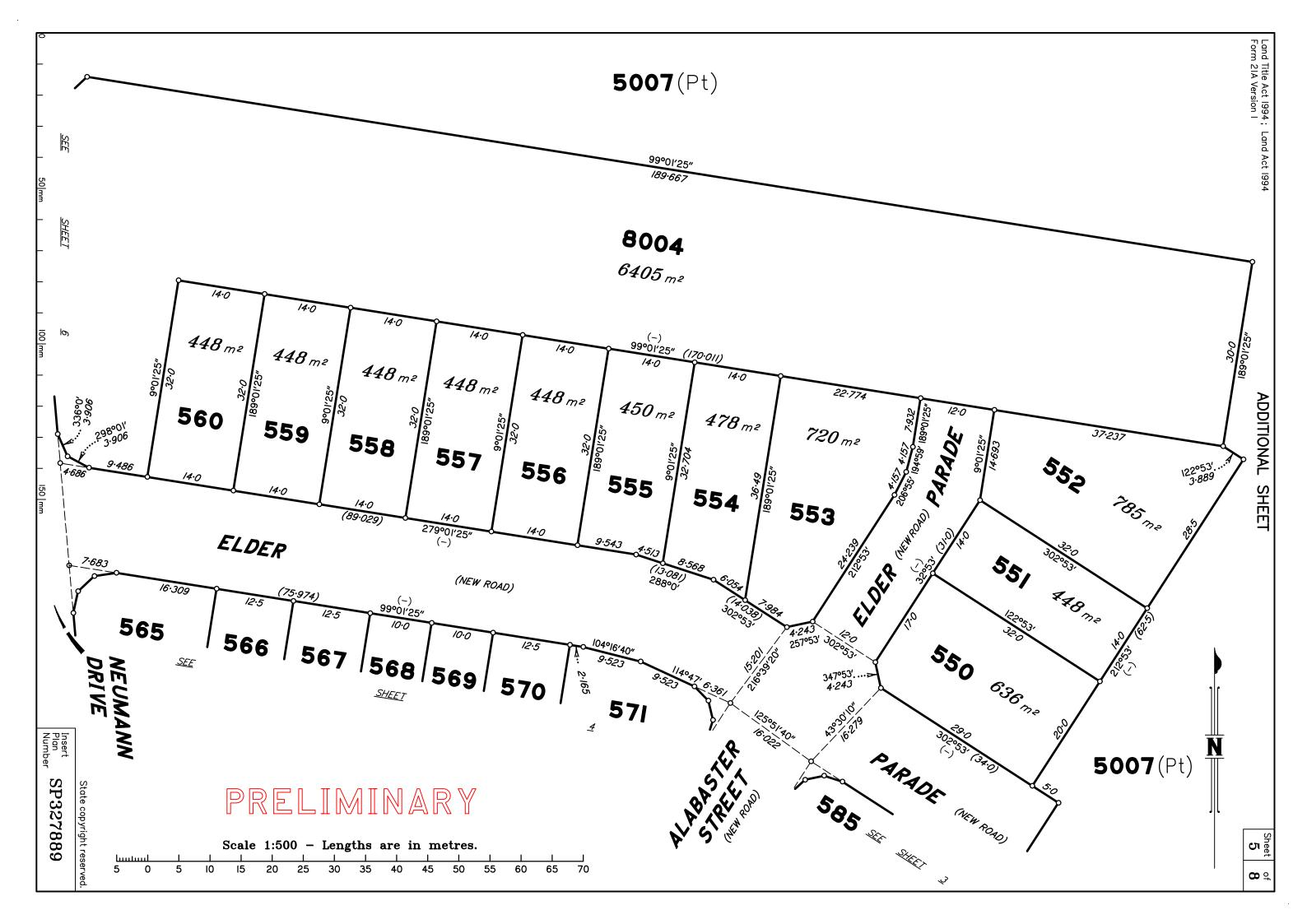


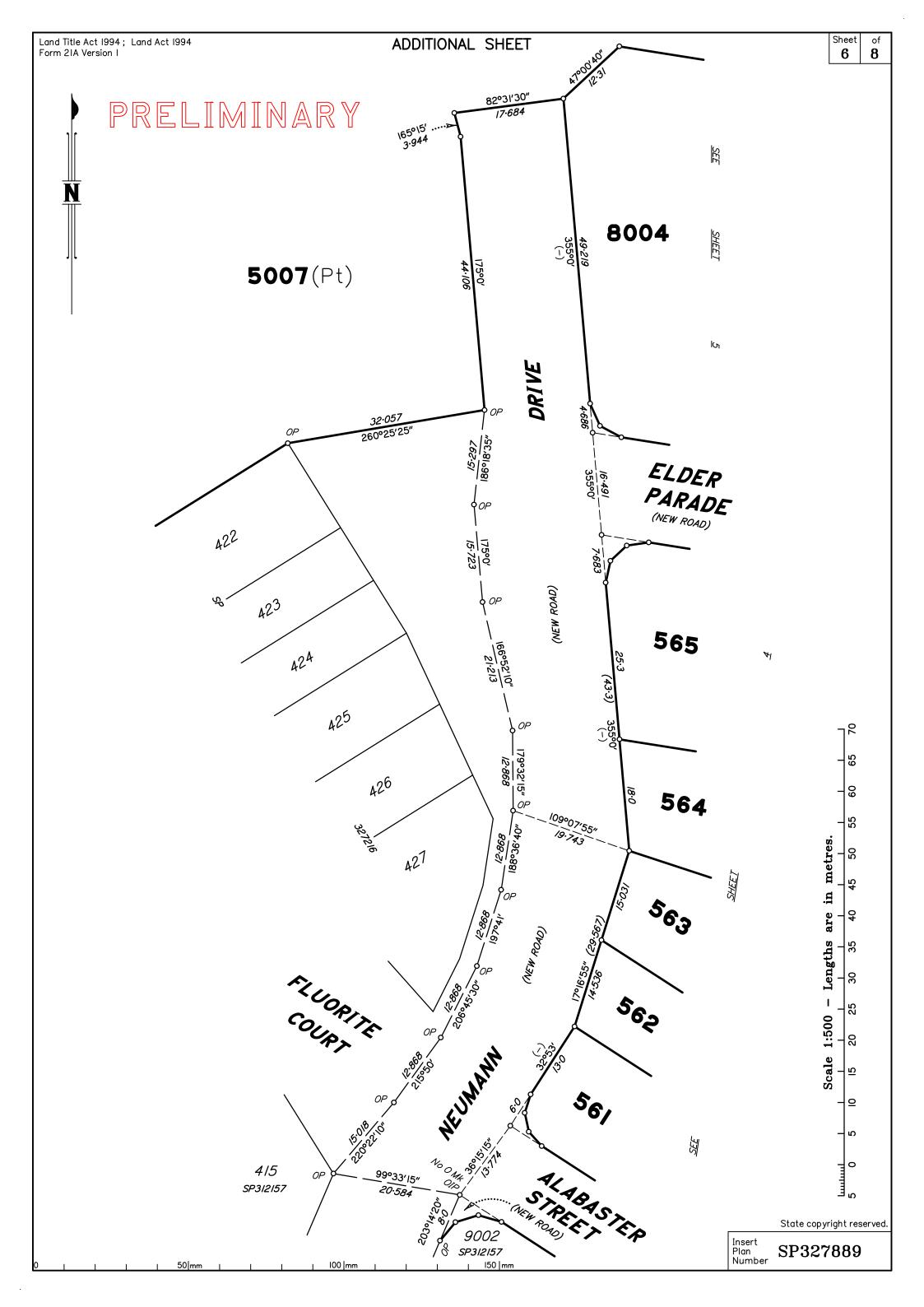


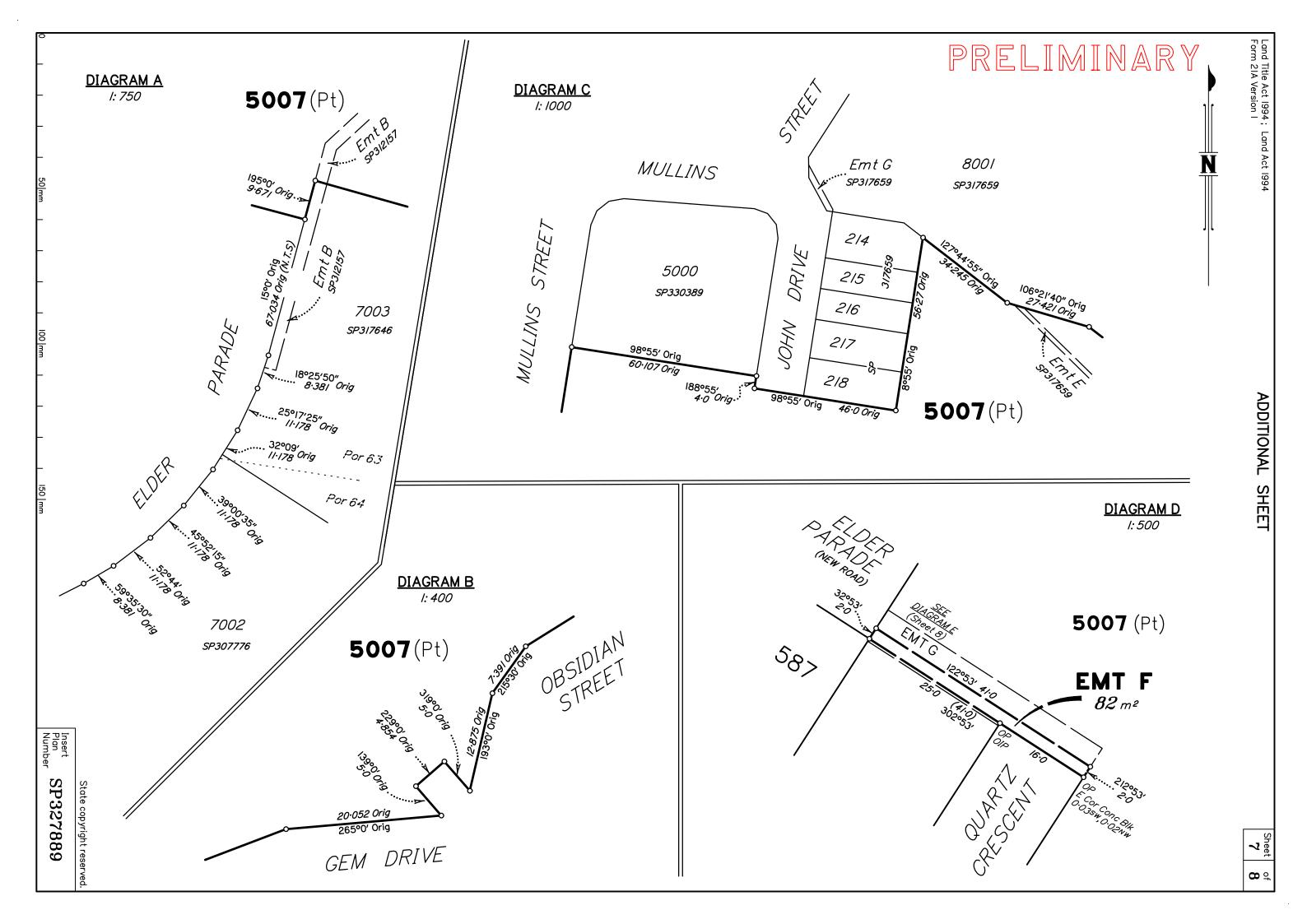
ADDITIONAL SHEET

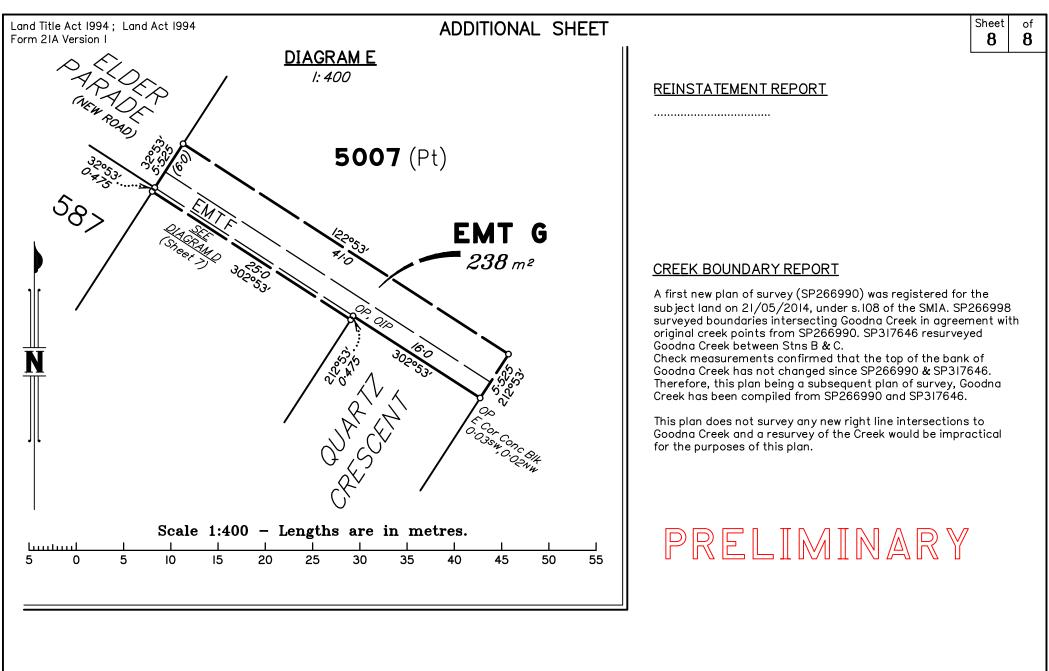
Sheet of **4**











M.G.A. COORDINATES (GDA-94)

STATION	EASTING	NORTHING	ZONE	P.U.	LINEAGE	METHOD	REMARKS

PERMANENT MARKS

РМ	ORIGIN	BEARING	DIST	NO	TYPE

STN	ΤΟ	ORIGIN	BEARING	DIST

TΔ	BI	F	Δ
/ /]	1.11		

100 mm

50 mm

TABLE B

	TADLL		_		
	CREEK POINTS			CREEK POINTS	
	BEARING	DISTANCE		BEARING	DISTANCE
4	139°00'20" Orig	43·054 Orig	D	230°0' Orig	11.551 Orig
	145°59'20" Orig	29.44 Orig		248°08' Orig	17.377 Orig
	192°19'50" Orig	38·193 Orig		193°34' Orig	14.013 Orig
	220°25′50″ Orig	20.647 Orig		174°59' Orig	11.201 Orig
	198°32′50″ Orig	76.561 Orig		196°57'30" Örig	22.199 Orig
	188°15' Orig	51.028 Orig		210°51′15″ Orig	28.574 Orig
	191°49′20″ Örig	29.084 Orig		288°02' Orig	13.732 Orig
	243°54'20" Orig	27.81 Orig		232°09' Orig	30·1 Orig
	311°50'30" Orig	40.293 Orig		220°39' Orig	15.28 Orig
	255°54′20″ Orig	52.65 Orig		180°48' Orig	8.231 Orig
	230°08′50″ Orig	28.84 Orig	В	125°19' Orig	9.502 Orig
?	209º15′50″ Orig	26.502 Orig	С	159°57'30" Örig	17.308 Orig
	5		1-	127°37'30" Orig	26.783 Orig
				201º21' Orig	24.118 Orig
				181°50' Orig	11.143 Orig
				129°07' Orig	12.95 Orig

150 mm

State copyright reserved.

SP327889

Insert Plan Number

REGISTERED OWNERS/LESSEES CONSENT TO SURVEY PLAN

QUEENSLAND TITLES REGISTRY Land Title Act 1994 and Land Act 1994 FORM 18A Version 1 Page [1] of [1]

1.	Survey Plan being consented to		
	Survey Plan Number.	SP327889	
	Registered Owners/Lessees. (names in full)	CANBERRA ESTATES CONSORTIUM NO 36 PTY LTD A.C.N. 156 442 312	

2. Consent by Registered Owner/Lessee

*As registered owner/s of this land, I/we agree to this plan and dedicate the Public Use Land as shown on this plan in accordance with Section 50 of the Land Title Act 1994.

Registered Owner Signature/s